CartoCosmos Leaflet 1.5.x for Planetary Mapping




Team Members:

Kaitlyn Lee (Lead), Scott Ames, Jacob Kaufman,

- **Christopher Moore**
- Mentor.
- Isaac Shaffer

Project Introduction





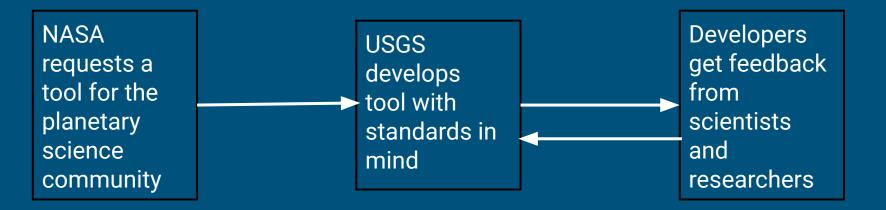
Trent Hare - Cartographer



Scott Akins - IT Specialist

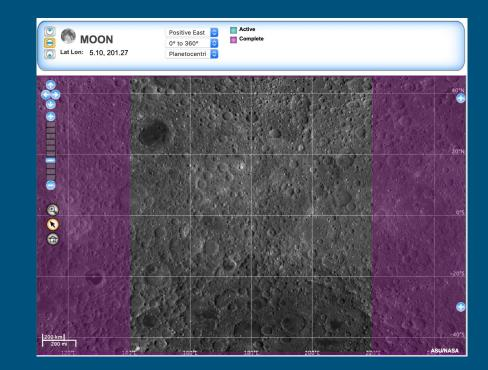


Client Workflow



USGS's Current Solution

- Pretending It's Earth
 - Data is being "faked out"/manipulated
- OpenLayers updated
- Short term Solution



Our Solution



- Modular
- Scales
- Projections
- Longitudes
- Latitudes
- Gazetteer name tags



Requirements & Technical Challenges

- Bi-weekly meetings with USGS
- Understanding Planetary Mapping
- Working with USGS planetary database
- Drafting Requirements
- Mastering JavaScript
- Understanding and Modifying Leaflet
- Understanding Jupyter Notebook





Conclusion

CartoCosmos *Leaflet 1.5.x for Planetary Mapping*

<u>Team Members:</u> Kaitlyn Lee (Lead), Scott Ames, Jacob Kaufman, Christopher Moore <u>Mentor</u>: Isaac Shaffer

